#### **Table of Contents**

- Introduction
- · State of Play
  - Coordination
  - Functioning and coordination of the infrastructure
  - · Usage of the infrastructure for spatial information
  - Data Sharing Arrangements
  - Costs and Benefits
- . Key Facts and Figures.
  - o Identification of spatial data with relevance to the environment (step 1)
  - Documentation of the data (metadata) (step 2)
  - Accessibility of the data through digital services (step 3)
  - Interoperability of spatial data sets (step 4)

#### Introduction

The INSPIRE Directive sets the minimum conditions for interoperable sharing and exchange of spatial data across Europe as part of a larger European Interoperability Framework and the e-Government Action Plan that contributes to the Digital Single Market Agenda. Article 21 of INSPIRE Directive defines the basic principles for monitoring and reporting. More detailed implementing rules regarding INSPIRE monitoring and reporting have been adopted as COMMISSION DECISION regarding INSPIRE monitoring and reporting on the 5th of June 2009.

This country fiche highlights the progress of in the various areas of INSPIRE implementation and presents an outlook of planned actions for further improvement of the INSPIRE implementation. The country fiche includes information **until May 2016** as a summary of the information acquired through:

- the 2016 tri-annual INSPIRE implementation report,
- monitoring report in May 2016

## State Of Play

#### Coordination

# National Contact Point

Name of Public Authority: Swiss Federal Office of Topography - swisstopo

Contact Email: Click to email

National INSPIRE Website: http://www.swisstopo.ch
MIG Contacts: Contact Person: Alain Buogo
Email: alain.buogo@swisstopo.ch

MIG T Contacts: Contact Person: Christine Najar

Email: christine.najar@swisstopo.ch

Contact Person: Alain Buogo

Email: alain.buogo@swisstopo.ch

### Key facts and figures

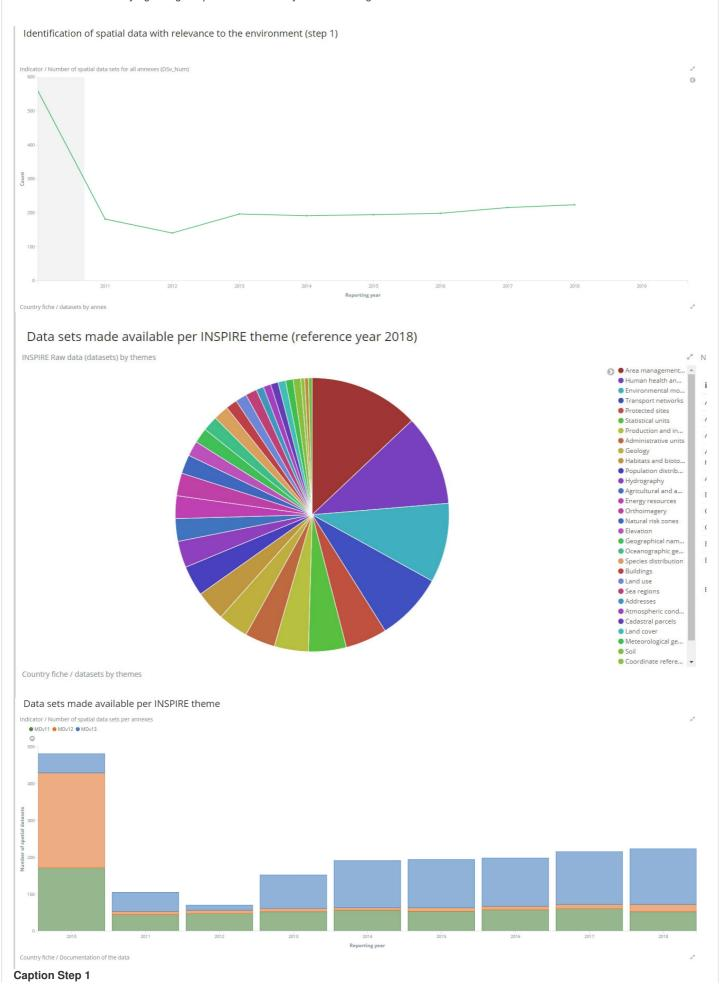
In addition to the above mentioned issues, the implementation of INSPIRE Directive requires Member States to take four main steps in relation to management of spatial datasets which fall under the Directive:

- Step 1: Identify spatial datasets
- Step 2: Document these datasets (metadata)
- Step 3: Provide services for identified spatial datasets (discovery, view, download)
- Step 4: Make spatial datasets interoperable by aligning them with the common data models.

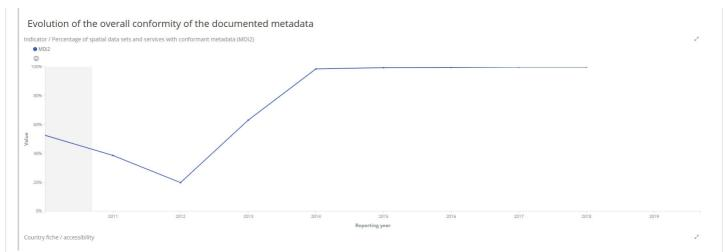
The key facts and figures presented in this country fiche are based on the information provided by Switzerland on the INSPIRE

dashboard. The provided statistics is not reflecting the data available on INSPIRE geoportal. The INSPIRE geoportal is updated on a regular and ongoing basis, whilst the INSPIRE dashboard is typically updated after every reporting round, on a yearly basis.

The conformity of the implementation is assessed against the full set of legal specifications set out by the Directive and the Implementing Rules and the commonly agreed good practices set out by the technical guidelines.

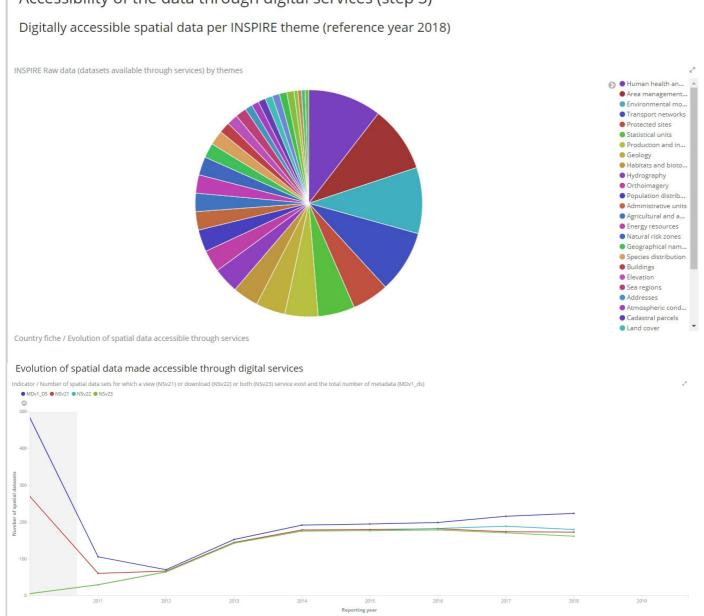


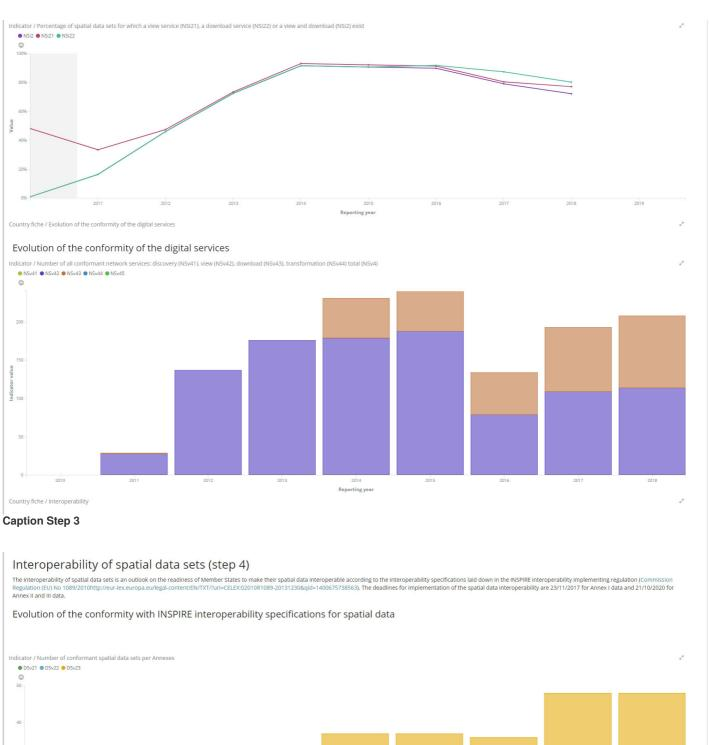
# Documentation of the data (metadata) (step 2) Evolution of documented data and conformity of the documentation Indicator / Number of spatial data set that have metadata (MDv1\_DS) and have conformant metadata (MDv2\_DS) ● MDv1\_DS ● MDv2\_DS Indicator / Number of conformant spatial data sets per Annexes Evolution of documented services and conformity of the documentation

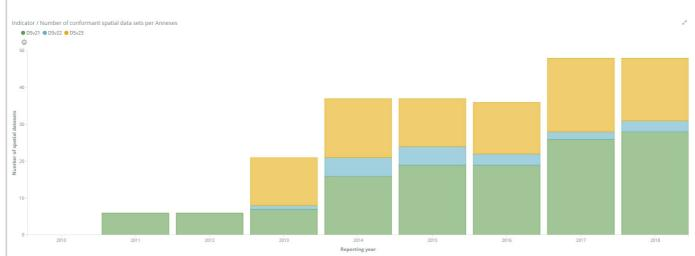


# Caption Step 2

# Accessibility of the data through digital services (step 3)







Caption Step 4