Table of Contents

- Introduction
- · State of Play
 - Coordination
 - Functioning and coordination of the infrastructure
 - Usage of the infrastructure for spatial information
 - Data Sharing Arrangements
 - Costs and Benefits
- · Key Facts and Figures.
 - Monitoring Indicators

Introduction

The INSPIRE Directive sets the minimum conditions for interoperable sharing and exchange of spatial data across Europe as part of a larger European Interoperability Framework and the e-Government Action Plan that contributes to the Digital Single Market Agenda. Article 21 of INSPIRE Directive defines the basic principles for monitoring and reporting. More detailed implementing rules regarding INSPIRE monitoring and reporting have been adopted as Commission Implementing Decision (EU) 2019/1372 on the 19th August 2019.

This country fiche highlights the progress in the various areas of INSPIRE implementation. It includes information on monitoring 2019 acquired in December 2019 and Member States update.

State Of Play

A high-level view on the governance, use and impact of the INSPIRE Directive in Cyprus. More detailed information is available on the INSPIRE knowledge base.

Coordination

National Contact Point

Name of Public Authority: Ministry of Interior

Contact Email: Click to email

National INSPIRE Website: http://www.geoportal.gov.cy/MOI/DLS/geoportal/geoportal.nsf/index_en/index_en?Op...

http://www.moi.gov.cy/dls

MIG Contacts: Contact Person: Andreas Hadjiraftis

Email: ahadjiraftis@dls.moi.gov.cy

Contact Person: Anthi Lakkotrypi - Koukkouri


Email: alakkotrypi@dls.moi.gov.cy

MIG T Contacts: Contact Person: Andreas Hadjiraftis

Email: ahadjiraftis@dls.moi.gov.cy

Contact Person: Anthi Lakkotrypi - Koukkouri

Email: alakkotrypi@dls.moi.gov.cy



Coordination Structure & Progress:

National Contact point

Name of public authority	Ministry of the Interior
Mailing address	Dimostheni Severi Avenue,
	1453, Nicosia
	Cyprus
Telephone number	
Fax number	(+ 357) 22 867872
E-mail	
Website address	www.moi.gov.cy
Contact person	Andreas Hadjiraftis, Secretary for PPP and Contact Point
Telephone number	(+ 357) 22 867813
E-mail	ahadjiraftis@dls.moi.gov.cy
Contact person substitute	Anthi Koukkouri-Lakkotrypi, Representative, Ministry of the Interior
Telephone number	(+ 357) 22 804819
E-mail	alakkotrypi@dls.moi.gov.cy

Coordination Structure

• The Ministry of the Interior of the Republic of Cyprus, based on the Law N.43 (I) /2010, has undertaken a coordinating role in the implementation of the INSPIRE Directive in Cyprus, while the Department of Lands and Surveys, the Department of Information Technology Services and the Department of Environment have undertaken a leading role in its organisation and implementation. Under the legislation, provisions are made for the creation of a Management Council, a Management Team, Technical Committees and Working Groups, as shown in detail in the diagram above.

Progress

Cyprus has made good progress on INSPIRE implementation since 2014. To remediate the delay on INSPIRE implementation which led to a legal pilot against Cyprus, Cyprus has initiated the following projects in 2014 which have led to implementations in 2015 and operational systems in 2016:

- 1. INSPIRE strategic plan and preparation of internet applications and data.
- 2. Preparation of a strategic plan for the Department of Lands and Surveys (DLS) and of three written calls for the further development of the new Land Information System (LIS), the development of an infrastructure for spatial and other data in Cyprus and the establishment of a pilot programme.
- 3. Development of a geoportal at the DLS (DLS portal).

The new strategic plan for implementing the INSPIRE programme, includes a detailed analysis of the current state of play, it details the risks and costs and provides recommendations on how to fully comply with the Directive and the timetables.

The spatial data was documented and published in a catalogue and these metadata were posted on 14 January 2016 on the geoportal of the Republic of Cyprus at www.geoportal.gov.cy.

Functioning and coordination of the infrastructure

- The INSPIRE Directive was transposed in the national law of the Republic of Cyprus with the enactment of Law N.43(I)/2010 on 14 May 2010.
- Cyprus connected their national discovery service to the EU geoportal, allowing for the publication of metadata for the available spatial data sets and services on the EU geoportal.
- The catalogue of spatial data and services is generated by the Ministry of the Interior and is to be completed by all responsible parties under Law N.43 (I)/2010.
- Information is available through the geoportal of the Republic of Cyprus at www.geoportal.gov.cy.
- Following issues identified in the strategic plan for the development of INSPIRE in Cyprus, recommendations were made
 and are gradually being implemented under the governance of the INSPIRE Management Board to optimize the
 functioning and coordination of the infrastructure.
- The Department of the Environment is represented in the coordination structure and has started to address the provisions of the INSPIRE Directive in relation to other EU Environmental Directives.
- Six years after the enactment of Law N.43 (I) / 2010 and the transposition of the INSPIRE Directive the application still shows some bottlenecks that need further addressing such as:
 - Incomplete application of rules
 - Non-interoperable information systems
 - Lack of expertise
 - Time consuming procedures for further upgrading the LIS and the national portal.

Usage of the infrastructure for spatial information

- Public authorities are using the infrastructure for different tasks e.g. town planning, environmental studies, network development (water, sewerage, telecom, electricity ...), census, web applications.
- The general public has access to the spatial data through the national geoportal and the DLS Land Information System (LIS). No concrete numbers on the use are provided, but it is expected that the public access and use will boost now the geoportal is available and the supporting DLS LIS is updated.
- Cross-border use of the infrastructure is limited to participation in European initiatives such as EuroGeographics and international projects.

Data sharing arrangements

- Most of the data are available for free access and use. Only a small number of data are available for a very small fee. The
 current data-sharing application used in the Republic of Cyprus can be considered adequately successful and effective.
 Further use of the electronic services already created will, in the near future, indicate whether the existing policy needs to
 be adjusted slightly.
- The obligation to establish rules for the sharing of spatial under a single licensing framework is described in Law N.43 (I) / 2010. These rules will become more concrete with the further implementation of the national geoportal.
- The provisions relating to the sharing of spatial data among the public authorities of Cyprus will be applied in the same manner to public authorities of other EU member states and EU institutions, solely for environment related purposes.

Costs and benefits

- The cost for the further development of the current National Geospatial Information Infrastructure cannot yet be determined.
- Costs are divided into three categories: infrastructure development cost, cost of production of basic geospatial reference data, and compliance costs for data producers.
- · Concrete strategic actions, their implementation costs (human resources and budget) and the roadmap for

- implementation are outlined in the strategic plan (p.68 p.71). The implementation report contains an extract from this strategic plan with information on estimated costs of the strategic actions for the implementation of the infrastructure.
- · Many qualitative benefits are outlined such as the rationalization of the economic investments and of the operational costs, thanks to the removal of duplications; a stronger participatory democracy and better competitiveness thanks to the public access to data, growing transparency and data sharing.

Key facts and figures

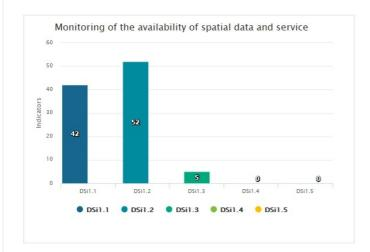
Cyprus 🛫

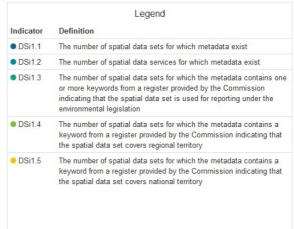


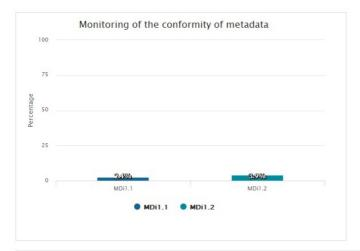
Indicators in support of Commission Decision (EU) 2019/1372 implementing Directive 2007/2/EC (INSPIRE) as regards to monitoring and reporting

Graphs generated with data taken from: https://inspire-geoportal.ec.europa.eu/mr2019 details.html?country=cy

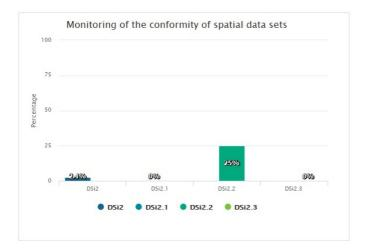
The date of harvest metadata: 16/12/2019

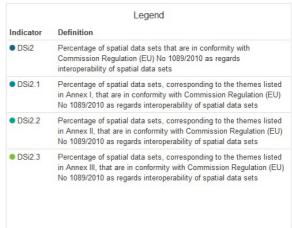


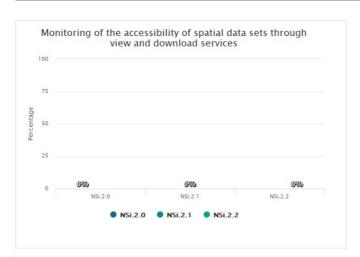





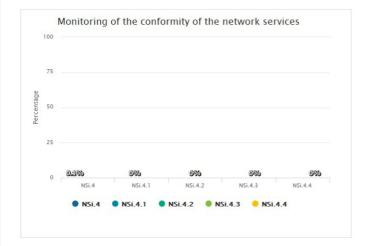












Indicator	Definition
NSi.4	Percentage of the network services that are in conformity with Commission Regulation (EC) No 976/2009 as regards the Network Services
● NSi.4.1	Percentage of the discovery services that are in conformity with Commission Regulation (EC) No 976/2009 as regards the Network Services
● NSi.4.2	Percentage of the view services that are in conformity with Commission Regulation (EC) No 976/2009 as regards the Network Services
● NSi.4.3	Percentage of the download services that are in conformity with Commission Regulation (EC) No 976/2009 as regards the Network Services
NSi.4.4	Percentage of the transformation services that are in conformity with Commission Regulation (EC) No 976/2009 as regards the Network Services